### ORDINANCE NO. 2020 - 30

AN ORDINANCE AMENDING ORDINANCE NO. 2002-09, THE FLOW WAY COMMUNITY DEVELOPMENT DISTRICT, AS PREVIOUSLY AMENDED BY ORDINANCE 2016-35; AMENDING THE DISTRICT BY EXPANDING THE EXTERNAL BOUNDARIES, INCREASING THE DISTRICT FROM 849.40 ACRES TO 859.40 ACRES, OR 10.00 ADDITIONAL ACRES; PROVIDING FOR CONFLICT AND SEVERABILITY; PROVIDING FOR INCLUSION IN THE CODE OF LAWS AND ORDINANCES; AND PROVIDING FOR AN EFFECTIVE DATE.

WHEREAS, on February 26, 2002, the Board of County Commissioners (Board) adopted Ordinance No. 2002-09 establishing the Flow Way Community Development District, as a community development district within the meaning of Chapter 190, Florida Statutes; and

WHEREAS, the original boundaries set forth in Ordinance No. 2002-09 established boundaries resulting in 829.74 acres, more or less; and

WHEREAS, on November 15, 2016, the Board adopted Ordinance No. 2016-35, amending the boundaries of the Flow Way Community Development District by annexing 19.66 acres as authorized by Section 190.046(1), Florida State Statutes, which resulted in a total acreage of 849.40 acres; and

WHEREAS, the Board of Supervisors of the Flow Way Community Development District (Petitioner), has petitioned the Board to annex an additional 10.00 acres as authorized by Section 190.046(1), Florida Statutes, which would result in a total acreage of 859.40 acres; and

WHEREAS, the Board considered the Petition at a duly noticed public hearing.
WHEREAS, upon consideration of the Petition, the Board determined the following:

- 1. The statements made within the Petition are true and correct.
- 2. Amending the Ordinance is not inconsistent with any applicable element or portion of the state and local comprehensive plan.
- 3. The land within the District continues to be of sufficient size, to be sufficiently compact, and to be sufficiently contiguous to be developable as a functionally interrelated community.
- 4. The Amendment will not expand the district greater than 50 percent of the land in the initial district, and in no event greater than 1,000 acres on a cumulative net basis.

- 5. The District continues to be the best alternative available for delivering community development services and facilities to the area serviced by the District.
- 6. The services and facilities of the District will continue to not be incompatible with the capacity and uses of any existing local and regional community development services and facilities.
- 7. The area to be served by the District remains amenable to separate special-district governance; and

WHEREAS, the Board finds that Petitioner has otherwise satisfied all requirements set forth in Section 190.046, Florida Statutes, and recommends approval of the expansion powers based on the contents of the petition.

# NOW, THEREFORE, BE IT ORDAINED BY THE BOARD OF COUNTY COMMISSIONERS OF COLLIER COUNTY, FLORIDA that:

# SECTION ONE: AMENDMENT OF ORDINANCE NO. 2002-09, AS PREVIOUSLY AMENDED BY ORDINANCE 2016-35.

The current legal description of the District described in Exhibit A, is hereby superseded and replaced by the legal description of the District described in Exhibit B, to reflect the expansion of the District.

#### SECTION TWO: EXTERNAL BOUNDARIES OF THE DISTRICT.

The external boundaries of the District encompass 859.40 acres of land, more or less, as described in Exhibit B.

#### SECTION THREE: CONFLICT AND SEVERABILITY.

In the event this Ordinance conflicts with any other ordinance of Collier County or other applicable law, the more restrictive shall apply. If any phrase or portion of this Ordinance is held invalid or unconstitutional by any court of competent jurisdiction, such portion shall be deemed a separate, distinct and independent provision and such holding shall not affect the validity of the remaining portion.

#### SECTION FOUR: INCLUSION IN THE CODE OF LAWS AND ORDINANCES.

The provisions of this Ordinance shall become and be made a part of the Code of Laws and Ordinance of Collier County, Florida. The sections of the Ordinances may be renumbered or

relettered to accomplish such, and the word "ordinance" may be changed to "section," "article," or any other appropriate word.

#### **SECTION FIVE:** EFFECTIVE DATE

This Ordinance shall become effective upon filing with the Florida Department of State.

ATTEST: CRYSTAL K. KINZEL CLERK

BOARD OF COUNTY COMMISSIONERS COLLIER COUNTY, FLORIDA

Deputy Clerk

By: BURT L.SAUNDERS, CHAIRMAN

Attest as to Chairman's

signature only.

Approved as to form and legality:

Jeffrey A. Klatzkow, County Attorney

This ordinance filed with the Secretary of State's Office the 15th day of October, 2000 and acknowledgement of that

filing received this Noth day of October, 2000.

an M

#### EXHIBIT "A"

### RHODES & RHODES LAND SURVEYING, INC.

28100 BONITA GRANDE DRIVE, SUITE 107 BONITA SPRINGS, FL 34135 PHONE (239) 405-8166 FAX (239) 405-8163

#### LEGAL DESCRIPTION

A PARCEL OR TRACT OF LAND SITUATED IN THE STATE OF FLORIDA, COUNTY OF COLLIER, LYING IN SECTIONS 10, 11, 15 AND 22, TOWNSHIP 48 SOUTH, RANGE 26 EAST, SAID PARCEL ALSO BEING A PORTION OF ESPLANADE GOLF AND COUNTRY CLUB OF NAPLES, AS RECORDED IN PLAT BOOK 53 PAGES 1 THROUGH 64 (INCLUSIVE) AND BEING FURTHER DESCRIBED AS FOLLOWS:

BEGINNING AT THE SOUTHEAST CORNER OF THE SOUTHWEST QUARTER OF SECTION 22, TOWNSHIP 48 SOUTH, RANGE 26 EAST, COLLIER COUNTY, FLORIDA, SAID POINT ALSO BEING ON THE SOUTHERLY BOUNDARY OF SAID ESPLANADE GOLF AND COUNTRY CLUB OF NAPLES AS RECORDED IN PLAT BOOK 53 PAGES 1 THROUGH 64 (INCLUSIVE); THENCE ALONG THE SOUTHERLY BOUNDARY OF THE PLAT OF SAID ESPLANADE GOLF AND COUNTRY CLUB OF NAPLES, NORTH 89°58'48" WEST, A DISTANCE OF 990.32 FEET; THENCE NORTH 00°17'41" WEST, A DISTANCE OF 1332.48 FEET; THENCE NORTH 89°59'45" EAST, A DISTANCE OF 328.98 FEET; THENCE NORTH 00°20'27" WEST, A DISTANCE OF 1332.63 FEET TO AN INTERSECTION WITH THE SOUTH LINE OF THE NORTHWEST QUARTER OF SECTION 22, TOWNSHIP 48 SOUTH, RANGE 26 EAST; THENCE ALONG SAID SOUTH FRACTION LINE, SOUTH 89°58'17" WEST, A DISTANCE OF 655.76 FEET; THENCE NORTH 00°14'37" WEST, A DISTANCE OF 1332.01 FEET; THENCE ALONG SAID FRACTION LINE, SOUTH 89°57'09" WEST, A DISTANCE 653.40 FEET; THENCE NORTH 00°09'00" WEST, A DISTANCE OF 1332.05 FEET TO AN INTERSECTION WITH THE NORTH LINE OF SAID SECTION 22; THENCE ALONG THE NORTH LINE OF SAID SECTION 22, SOUTH 89°54'39" WEST, A DISTANCE OF 651.08 FEET TO THE NORTHWEST CORNER OF SAID SECTION 22, SAID POINT ALSO BEING THE SOUTHWEST CORNER OF SECTION 15, TOWNSHIP 48 SOUTH, RANGE 26 EAST AND ALSO BEING THE WESTERLY BOUNDARY OF SAID PLAT OF ESPLANADE GOLF AND COUNTRY CLUB OF NAPLES; THENCE ALONG THE WEST LINE OF SAID SECTION 15 AND THE WESTERLY BOUNDARY OF SAID ESPLANADE PLAT THE FOLLOWING TWO COURSES, COURSE ONE: NORTH 00°07'09" WEST, A DISTANCE OF 2,663.01 FEET TO THE NORTHWEST CORNER OF THE SOUTHWEST QUARTER OF SAID SECTION 15; COURSE TWO: THENCE ALONG THE WEST LINE OF THE NORTHWEST QUARTER OF SAID SECTION 15, NORTH 00°07'13" WEST, A DISTANCE OF 988.29 FEET TO A POINT ON A NON-TANGENTIAL CURVE, SAID POINT ALSO BEING THE SOUTHWEST CORNER OF TRACT "P6" OF SAID PLAT OF ESPLANADE GOLF AND COUNTRY CLUB OF NAPLES; THENCE ALONG THE SOUTHERLY BOUNDARY OF SAID TRACT "P6" THE FOLLOWING 45 COURSES; COURSE ONE: NORTHEASTERLY, 185.62 FEET ALONG THE ARC OF A CIRCULAR CURVE, CONCAVE NORTHWESTERLY, HAVING A RADIUS OF 359.00 FEET, THROUGH A CENTRAL ANGLE OF 29°37'31" AND BEING SUBTENDED BY A CHORD THAT BEARS NORTH 54°28'20" EAST, 183.56 FEET TO A POINT OF REVERSE CURVATURE; COURSE TWO: THENCE NORTHEASTERLY, 124.90 FEET ALONG THE ARC OF A CIRCULAR CURVE, CONCAVE SOUTHEASTERLY, HAVING A RADIUS OF 381.00 FEET, THROUGH A CENTRAL ANGLE OF 18°46'59" AND BEING SUBTENDED BY A CHORD THAT BEARS NORTH 49°03'05" EAST, 124.34 FEET TO A POINT OF REVERSE CURVATURE; COURSE THREE: THENCE NORTHEASTERLY, 150.54 FEET ALONG THE ARC OF A CIRCULAR CURVE, CONCAVE NORTHWESTERLY, HAVING A RADIUS OF 312.00 FEET, THROUGH A CENTRAL ANGLE OF 27°38'40" AND BEING SUBTENDED BY A CHORD THAT BEARS NORTH 44°37'14" EAST, 149.08 FEET TO A POINT OF REVERSE CURVATURE; COURSE FOUR: THENCE NORTHEASTERLY, 123.39 FEET ALONG THE ARC OF A CIRCULAR CURVE, CONCAVE SOUTHEASTERLY, HAVING A RADIUS OF 1,988.00 FEET, THROUGH A CENTRAL ANGLE OF 03°33'22" AND BEING SUBTENDED BY A CHORD THAT BEARS NORTH 32°34'35" EAST, 123.37 FEET TO A POINT OF REVERSE CURVATURE; COURSE FIVE: THENCE NORTHERLY, 252.43 FEET ALONG THE ARC OF A CIRCULAR CURVE, CONCAVE WESTERLY, HAVING A RADIUS OF 412.00 FEET, THROUGH A CENTRAL ANGLE OF 35°06'17" AND BEING SUBTENDED BY A CHORD THAT BEARS NORTH 16°48'08" EAST, 248.50 FEET TO A POINT OF REVERSE CURVATURE; COURSE SIX: THENCE NORTHERLY, 81.37 FEET ALONG THE ARC OF A CIRCULAR CURVE, CONCAVE EASTERLY, HAVING A RADIUS OF 188.00 FEET, THROUGH A CENTRAL ANGLE OF 24°47'52" AND BEING SUBTENDED BY A CHORD THAT BEARS NORTH 11°38'55" EAST, 80.73 FEET; COURSE SEVEN: THENCE NORTH 24°02'48" EAST, A DISTANCE OF 139.54 FEET TO A POINT OF CURVATURE; COURSE EIGHT: THENCE EASTERLY, 184.18 FEET ALONG THE ARC OF A CIRCULAR CURVE, CONCAVE SOUTHERLY, HAVING A RADIUS OF 98.00 FEET, THROUGH A CENTRAL ANGLE OF 107°41'02" AND BEING SUBTENDED BY A CHORD THAT BEARS NORTH 77°53'19" EAST, 158.25 FEET TO A POINT OF REVERSE CURVATURE; COURSE NINE: THENCE EASTERLY, 199.50 FEET ALONG THE ARC OF A CIRCULAR

28100 BONITA GRANDE DRIVE, SUITE 107 BONITA SPRINGS, FL 34135 PHONE (239) 405-8168 FAX (239) 405-8163

CURVE, CONCAVE NORTHERLY, HAVING A RADIUS OF 212.00 FEET, THROUGH A CENTRAL ANGLE OF 53°55'06" AND BEING SUBTENDED BY A CHORD THAT BEARS SOUTH 75°13'43" EAST, 192.22 FEET; COURSE TEN: THENCE NORTH 77°48'44" EAST, A DISTANCE OF 98.12 FEET TO A POINT OF CURVATURE; COURSE ELEVEN: THENCE EASTERLY, 68.66 FEET ALONG THE ARC OF A CIRCULAR CURVE, CONCAVE SOUTHERLY, HAVING A RADIUS OF 88.00 FEET, THROUGH A CENTRAL ANGLE OF 44°42'20" AND BEING SUBTENDED BY A CHORD THAT BEARS SOUTH 79°50'06" EAST, 66.93 FEET; COURSE TWELVE: THENCE SOUTH 57°28'56" EAST, A DISTANCE OF 38.87 FEET TO A POINT OF CURVATURE; COURSE THIRTEEN: THENCE EASTERLY, 140.15 FEET ALONG THE ARC OF A CIRCULAR CURVE, CONCAVE NORTHERLY, HAVING A RADIUS OF 112.00 FEET, THROUGH A CENTRAL ANGLE OF 71°41'55" AND BEING SUBTENDED BY A CHORD THAT BEARS NORTH 86°40'07" EAST, 131.19 FEET TO A POINT OF REVERSE CURVATURE; COURSE FOURTEEN: THENCE NORTHEASTERLY, 113.60 FEET ALONG THE ARC OF A CIRCULAR CURVE, CONCAVE SOUTHEASTERLY, HAVING A RADIUS OF 225.00 FEET, THROUGH A CENTRAL ANGLE OF 28°55'44" AND BEING SUBTENDED BY A CHORD THAT BEARS NORTH 65°17'01" EAST, 112.40 FEET TO A POINT OF REVERSE CURVATURE; COURSE FIFTEEN: THENCE NORTHEASTERLY, 101.15 FEET ALONG THE ARC OF A CIRCULAR CURVE, CONCAVE NORTHWESTERLY, HAVING A RADIUS OF 212.00 FEET, THROUGH A CENTRAL ANGLE OF 27°20'10" AND BEING SUBTENDED BY A CHORD THAT BEARS NORTH 66°04'48" EAST, 100.19 FEET TO A POINT OF REVERSE CURVATURE; COURSE SIXTEEN: THENCE EASTERLY, 38.76 FEET ALONG THE ARC OF A CIRCULAR CURVE, CONCAVE SOUTHERLY, HAVING A RADIUS OF 38.00 FEET, THROUGH A CENTRAL ANGLE OF 58°26'43" AND BEING SUBTENDED BY A CHORD THAT BEARS NORTH 81°38'05" EAST, 37.10 FEET TO A POINT OF REVERSE CURVATURE; COURSE SEVENTEEN: THENCE EASTERLY, 119.37 FEET ALONG THE ARC OF A CIRCULAR CURVE, CONCAVE NORTHERLY, HAVING A RADIUS OF 212.00 FEET, THROUGH A CENTRAL ANGLE OF 32°15'37" AND BEING SUBTENDED BY A CHORD THAT BEARS SOUTH 85°16'22" EAST, 117.80 FEET TO A POINT OF REVERSE CURVATURE; COURSE EIGHTEEN: THENCE EASTERLY, 75.62 FEET ALONG THE ARC OF A CIRCULAR CURVE, CONCAVE SOUTHERLY, HAVING A RADIUS OF 188.00 FEET, THROUGH A CENTRAL ANGLE OF 23°02'51" AND BEING SUBTENDED BY A CHORD THAT BEARS SOUTH 89°52'45" EAST, 75.12 FEET TO A POINT OF REVERSE CURVATURE; COURSE NINETEEN: THENCE EASTERLY, 172.97 FEET ALONG THE ARC OF A CIRCULAR CURVE, CONCAVE NORTHERLY, HAVING A RADIUS OF 212.00 FEET, THROUGH A CENTRAL ANGLE OF 46°44'53" AND BEING SUBTENDED BY A CHORD THAT BEARS NORTH 78°16'14" EAST, 168.21 FEET TO A POINT OF REVERSE CURVATURE; COURSE TWENTY: THENCE EASTERLY, 92.94 FEET ALONG THE ARC OF A CIRCULAR CURVE, CONCAVE SOUTHERLY, HAVING A RADIUS OF 188.00 FEET, THROUGH A CENTRAL ANGLE OF 28°19'29" AND BEING SUBTENDED BY A CHORD THAT BEARS NORTH 69°03'32" EAST, 92.00 FEET TO A POINT OF REVERSE CURVATURE; COURSE TWENTY-ONE: THENCE EASTERLY, 113.65 FEET ALONG THE ARC OF A CIRCULAR CURVE, CONCAVE NORTHWESTERLY, HAVING A RADIUS OF 212.00 FEET, THROUGH A CENTRAL ANGLE OF 30°42'52" AND BEING SUBTENDED BY A CHORD THAT BEARS NORTH 67°51'50" EAST, 112.29 FEET; COURSE TWENTY-TWO: THENCE NORTH 52°30'22" EAST, A DISTANCE OF 75.67 FEET TO A POINT OF CURVATURE; COURSE TWENTY-THREE: THENCE EASTERLY, 185.77 FEET ALONG THE ARC OF A CIRCULAR CURVE, CONCAVE SOUTHERLY, HAVING A RADIUS OF 188.00 FEET, THROUGH A CENTRAL ANGLE OF 56°37'01" AND BEING SUBTENDED BY A CHORD THAT BEARS NORTH 80°48'53" EAST, 178.31 FEET; COURSE TWENTY-FOUR: THENCE SOUTH 70°52'38" EAST, A DISTANCE OF 215.48 FEET TO A POINT OF CURVATURE; COURSE TWENTY-FIVE: THENCE EASTERLY, 84.99 FEET ALONG THE ARC OF A CIRCULAR CURVE, CONCAVE NORTHERLY, HAVING A RADIUS OF 312.00 FEET, THROUGH A CENTRAL ANGLE OF 15°36'30" AND BEING SUBTENDED BY A CHORD THAT BEARS SOUTH 78°40'53" EAST, 84.73 FEET TO A POINT OF REVERSE CURVATURE; COURSE TWENTY-SIX: THENCE EASTERLY, 72.99 FEET ALONG THE ARC OF A CIRCULAR CURVE, CONCAVE SOUTHERLY, HAVING A RADIUS OF 138.00 FEET, THROUGH A CENTRAL ANGLE OF 30°18'09" AND BEING SUBTENDED BY A CHORD THAT BEARS SOUTH 71°20'03" EAST, 72.14 FEET TO A POINT OF REVERSE CURVATURE; COURSE TWENTY-SEVEN: THENCE EASTERLY, 109.44 FEET ALONG THE ARC OF A CIRCULAR CURVE, CONCAVE NORTHERLY, HAVING A RADIUS OF 162.00 FEET, THROUGH A CENTRAL ANGLE OF 38°42'28" AND BEING SUBTENDED BY A CHORD THAT BEARS SOUTH 75°32'13" EAST, 107.37 FEET TO A POINT OF REVERSE CURVATURE; COURSE TWENTY-EIGHT: THENCE EASTERLY, 82.55 FEET ALONG THE ARC OF A CIRCULAR CURVE, CONCAVE SOUTHERLY, HAVING A RADIUS OF 138.00 FEET, THROUGH A CENTRAL ANGLE OF 34°16'32" AND BEING SUBTENDED BY A CHORD THAT BEARS SOUTH 77°45'11" EAST, 81.33 FEET TO A POINT OF REVERSE CURVATURE; COURSE TWENTY-NINE: THENCE EASTERLY, 91.37 FEET ALONG THE ARC OF A CIRCULAR CURVE, CONCAVE NORTHERLY, HAVING A RADIUS OF 162.00 FEET, THROUGH A CENTRAL

26100 BONITA GRANDE DRIVE, SUITE 107 BONITA SPRINGS, FL 34135 PHONE (239) 405-6166 FAX (239) 405-6163

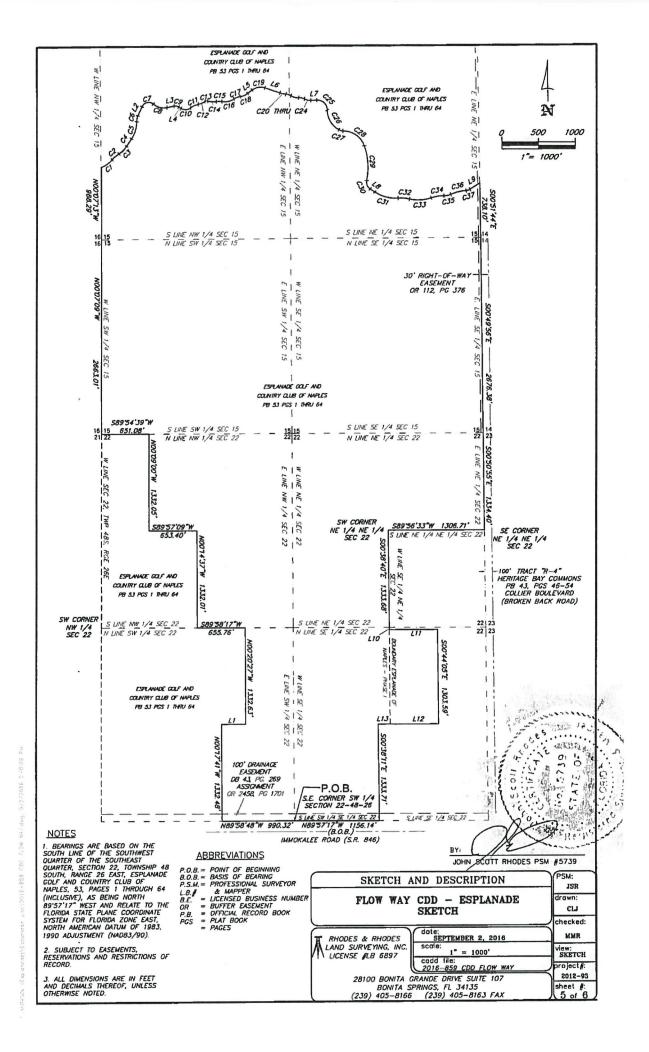
ANGLE OF 32° 18'53" AND BEING SUBTENDED BY A CHORD THAT BEARS SOUTH 76°46'21" EAST, 90.16 FEET: COURSE THIRTY: THENCE NORTH 87°04'12" EAST, A DISTANCE OF 80.88 FEET TO A POINT OF CURVATURE; COURSE THIRTY-ONE: THENCE SOUTHEASTERLY, 224.07 FEET ALONG THE ARC OF A CIRCULAR CURVE. CONCAVE SOUTHWESTERLY, HAVING A RADIUS OF 138.00 FEET, THROUGH A CENTRAL ANGLE OF 93°01'46" AND BEING SUBTENDED BY A CHORD THAT BEARS SOUTH 46°24'55" EAST, 200.25 FEET TO A POINT OF REVERSE CURVATURE; COURSE THIRTY-TWO: THENCE SOUTHEASTERLY, 330.36 FEET ALONG THE ARC OF A CIRCULAR CURVE, CONCAVE NORTHEASTERLY, HAVING A RADIUS OF 312.00 FEET. THROUGH A CENTRAL ANGLE OF 60°40'03" AND BEING SUBTENDED BY A CHORD THAT BEARS SOUTH 30°14'03" EAST, 315.14 FEET TO A POINT OF COMPOUND CURVATURE; COURSE THIRTY-THREE: THENCE EASTERLY, 57.69 FEET ALONG THE ARC OF A CIRCULAR CURVE, CONCAVE NORTHERLY, HAVING A RADIUS OF 112.00 FEET, THROUGH A CENTRAL ANGLE OF 29°30'43" AND BEING SUBTENDED BY A CHORD THAT BEARS SOUTH 75°19'26" EAST, 57.05 FEET TO A POINT OF REVERSE CURVATURE; COURSE THIRTY-FOUR: THENCE SOUTHEASTERLY, 383.12 FEET ALONG THE ARC OF A CIRCULAR CURVE, CONCAVE SOUTHWESTERLY, HAVING A RADIUS OF 308.00 FEET, THROUGH A CENTRAL ANGLE OF 71°16'11" AND BEING SUBTENDED BY A CHORD THAT BEARS SOUTH 54°26'42" EAST, 358.89 FEET TO A POINT OF COMPOUND CURVATURE; COURSE THIRTY-FIVE: THENCE SOUTHERLY, 484.39 FEET ALONG THE ARC OF A CIRCULAR CURVE, CONCAVE WESTERLY, HAVING A RADIUS OF 908.00 FEET, THROUGH A CENTRAL ANGLE OF 30°33'57" AND BEING SUBTENDED BY A CHORD THAT BEARS SOUTH 03°31'38" EAST, 478.67 FEET TO A POINT OF REVERSE CURVATURE; COURSE THIRTY-SIX: THENCE SOUTHEASTERLY, 134.34 FEET ALONG THE ARC OF A CIRCULAR CURVE, CONCAVE NORTHEASTERLY, HAVING A RADIUS OF 112.00 FEET, THROUGH A CENTRAL ANGLE OF 68°43'29" AND BEING SUBTENDED BY A CHORD THAT BEARS SOUTH 22°36'24" EAST, 126.43 FEET; COURSE THIRTY-SEVEN: THENCE SOUTH 56°58'09" EAST, A DISTANCE OF 74.98 FEET TO A POINT OF CURVATURE; COURSE THIRTY-EIGHT: THENCE EASTERLY, 333.98 FEET ALONG THE ARC OF A CIRCULAR CURVE, CONCAVE NORTHERLY, HAVING A RADIUS OF 512.00 FEET, THROUGH A CENTRAL ANGLE OF 37°22'29" AND BEING SUBTENDED BY A CHORD THAT BEARS SOUTH 75°39'23" EAST, 328.09 FEET TO A POINT OF REVERSE CURVATURE; COURSE THIRTY-NINE: THENCE EASTERLY, 155.66 FEET ALONG THE ARC OF A CIRCULAR CURVE, CONCAVE SOUTHERLY, HAVING A RADIUS OF 488.00 FEET, THROUGH A CENTRAL ANGLE OF 18°16'33" AND BEING SUBTENDED BY A CHORD THAT BEARS SOUTH 85°12'21" EAST, 155.00 FEET TO A POINT OF REVERSE CURVATURE; COURSE FORTY: THENCE EASTERLY, 297.82 FEET ALONG THE ARC OF A CIRCULAR CURVE, CONCAVE NORTHERLY, HAVING A RADIUS OF 512.00 FEET, THROUGH A CENTRAL ANGLE OF 33°19'39" AND BEING SUBTENDED BY A CHORD THAT BEARS NORTH 87°16'06" EAST, 293.64 FEET TO A POINT OF REVERSE CURVATURE; COURSE FORTY-ONE: THENCE EASTERLY, 178.15 FEET ALONG THE ARC OF A CIRCULAR CURVE, CONCAVE SOUTHERLY, HAVING A RADIUS OF 488.00 FEET, THROUGH A CENTRAL ANGLE OF 20°54'59" AND BEING SUBTENDED BY A CHORD THAT BEARS NORTH 81°03'46" EAST, 177.16 FEET TO A POINT OF REVERSE CURVATURE: COURSE FORTY-TWO: THENCE EASTERLY, 94.41 FEET ALONG THE ARC OF A CIRCULAR CURVE. CONCAVE NORTHERLY, HAVING A RADIUS OF 212.00 FEET, THROUGH A CENTRAL ANGLE OF 25°30'56" AND BEING SUBTENDED BY A CHORD THAT BEARS NORTH 78°45'47" EAST, 93.63 FEET TO A POINT OF REVERSE CURVATURE; COURSE FORTY-THREE: THENCE EASTERLY, 217.08 FEET ALONG THE ARC OF A CIRCULAR CURVE, CONCAVE SOUTHERLY, HAVING A RADIUS OF 588.00 FEET, THROUGH A CENTRAL ANGLE OF 21°09'09" AND BEING SUBTENDED BY A CHORD THAT BEARS NORTH 76°34'54" EAST, 215.85 FEET TO A POINT OF REVERSE CURVATURE; COURSE FORTY-FOUR: THENCE EASTERLY, 54.98 FEET ALONG THE ARC OF A CIRCULAR CURVE, CONCAVE NORTHERLY, HAVING A RADIUS OF 103.00 FEET, THROUGH A CENTRAL ANGLE OF 30°35'07" AND BEING SUBTENDED BY A CHORD THAT BEARS NORTH 71°51'55" EAST, 54.33 FEET; COURSE FORTY-FIVE: THENCE NORTH 56°34'20" EAST, A DISTANCE OF 160.60 FEET TO THE SOUTHEAST CORNER OF SAID TRACT "P6" AND AN INTERSECTION WITH THE EASTERLY BOUNDARY OF SAID PLAT OF ESPLANADE GOLF AND COUNTRY CLUB OF NAPLES: THENCE ALONG SAID EASTERLY BOUNDARY OF ESPLANADE GOLF AND COUNTRY CLUB OF NAPLES THE FOLLOWING SIX COURSES; COURSE ONE: THENCE SOUTH 00°51'44" EAST, A DISTANCE OF 738.10 FEET; COURSE TWO: SOUTH 00°49'56" EAST, A DISTANCE OF 2,676.38 FEET TO THE SOUTHEAST CORNER OF SAID SECTION 15 AND THE NORTHEAST CORNER OF SECTION 22; COURSE THREE: SOUTH 00°50'55" EAST, A DISTANCE OF 1,334.40 FEET; COURSE FOUR: THENCE SOUTH 89°56'33" WEST, A DISTANCE OF 1,306.71 FEE; COURSE FIVE: THENCE SOUTH 00°38'40" EAST, A DISTANCE OF 1,333.68 FEET TO THE SOUTHEAST CORNER OF THE NORTHEAST QUARTER OF THE NORTHEAST QUARTER OF SAID SECTION 22; COURSE SIX: THENCE CONTINUE ALONG SAID FRACTION LINE, SOUTH 00°38'11" EAST, A DISTANCE OF

28100 BONITA GRANDE DRIVE, SUITE 107 BONITA SPRINGS, FL 34135 PHONE (239) 405-8166 FAX (239) 405-8163

30.52 FEET; THENCE NORTH 89°59'08" EAST, A DISTANCE OF 655.79 FEET; THENCE SOUTH 00°44'05" EAST, A DISTANCE OF 1,303.59 FEET; THENCE NORTH 89°59'29" WEST, A DISTANCE OF 658.03 FEET TO AN INTERSECTION WITH SAID EASTERLY BOUNDARY OF THE PLAT OF ESPLANADE GOLF AND COUNTRY CLUB OF NAPLES; THENCE CONTINUE ALONG THE BOUNDARY OF SAID PLAT THE FOLLOWING THREE COURSES: COURSE ONE: NORTH 89°59'29" WEST, A DISTANCE OF 164.50 FEET; COURSE TWO: THENCE SOUTH 00°38'11" EAST, A DISTANCE OF 1,333.71 FEET TO AN INTERSECTION WITH THE SOUTH LINE OF THE SOUTHWEST QUARTER OF THE SOUTHEAST QUARTER OF SAID SECTION 22; THENCE ALONG SAID SOUTH LINE, NORTH 89°57'17" WEST, A DISTANCE OF 1,156.14 FEET TO THE POINT OF BEGINNING.

PARCEL CONTAINS 849.40 ACRES, OR 36,999,864 SQUARE FEET, MORE OR LESS.

JOHN SOOTT RHODES, P.S.M., NO. LS5739 PROFESSIONAL SURVEYOR & MAPPER STATE OF FLORIDA



LINE	BEARING	DISTANCE
L1	N89°59'45"E	328.98'
L2	N24'02'48"E	139.54
	N77°48'44"E	98.12'
L4	S57'28'56"E	38.87'
L5	N52'30'22"E	75.67'
L6	S70'52'38"E	215.48'
L7	N87'04'12"E	80.88
L8	S56 '58'09"E	74.98'
L9	N56'34'20"E	160.60'
L10	S00'38'11"E	30.52
L11	N89'59'08"E	655.79
L12	N89°59'29"W	658.03
L13	N89°59'29"W	164.50'

CURVE	RADIUS	DELTA	ARC	CHORD	CHORD BEARING
C1	359.00'	29'37'31"	185.62'	183.56	N54°28'20"E
C2	381.00	18'46'59"	124.90'	124.34	N49°03'05"E
C3	312.00'	27'38'40"	150.54	149.08'	N44°37′14″E
C4	1988.00'	3'33'22"	123.39'	123.37	N32°34'35"E
C5	412.00'	3506'17"	252.43'	248.50	N16°48'08"E
C6	188.00'	24'47'52"	81.37'	80.73	N11'38'55"E
C7	98.00'	107'41'02"	184.18'	158.25	N77°53'19"E
C8	212.00'	<i>53'55'06"</i>	199.50'	192.22'	S7513'43"E
C9	88.00°	44'42'20"	68.66	66.93'	S79'50'06"E
C10	112.00'	71°41'55"	140.15	131.19'	N86°40'07"E
C11	225.00'	28'55'44"	113.60'	112.40'	N65°17'01"E
C12	212.00'	27'20'10"	101.15	100.19	N66°04'48"E
C13	<i>38.00</i> °	58'26'43"	38.76	37.10'	N81°38'05"E
C14	212.00'	3275'37"	119.37'	117.80'	S8516'22"E
C15	188.00	23'02'51"	75.62	75.12'	S89'52'45"E
C16	212.00'	46'44'53"	172.97'	168.21	N78°16'14"E
C17	188.00'	28'19'29"	92.94'	92.00'	N69°03'32"E
C18	212.00'	30'42'52"	113.65	112.29'	N67°51'50"E
C19	188.00'	56°37′01"	185.77'	178.31	N80°48'53"E
C20	312.00'	15'36'30"	84.99'	84.73'	S78'40'53"E
C21	138.00'	3018'09"	72.99'	72.14	S71°20'03"E
C22	162.00'	38'42'28"	109.44	107.37	S75'32'13"E
C23	138.00	34°16'32"	82.55	81.33'	577°45'11"E
C24	162.00'	3218'53"	91.37'	90.16	S76°46'21"E
C25	138.00'	93°01'46"	224.07'	200.25	S46°24'55"E
C26	312.00'	60°40'03"	330.36	315.14	S30°14'03"E
C27	112.00'	29'30'43"	57.69'	57.05'	S75°19'26"E
C28	308.00	71"16'11"	383.12	358.89	S54"26'42"E
C29	908.00	30'33'57"	484.39	478.67	S03'31'38"E
C30	112.00'	68°43'29"	134.34'	126.43	522'36'24"E
C31	512.00'	37'22'29"	333.98'	328.09	S75*39'23"E
C32	488.00'	18'16'33"	155.66	155.00	S85°12'21"E
C33	512.00'	3319'39"	297.82	293.64	N87°16'06"E
C34	488.00'	20.54.59"	178.15	177.16	N81°03'46"E
C35	212.00'	25°30'56"	94.41'	93.63'	N78°45'47"E
C36	588.00°	21'09'09"	217.08	215.85	N76°34'54"E
C37	103.00	30°35'07"	54.98'	54.33'	N71°51'55"E

SKETCH AND DESCRIPTION	PSM: JSR
FLOW WAY CDD ESPLANADE TABLES	drawn:
RHODES & RHODES LAND SURVEYING, INC. LICENSE #LB 6897  Codd file:  SEPTEMBER 2, 2018  SCOI:  Codd file:  Codd file:	MMR view: SKETCH
28100 BONITA GRANDE DRIVE SUITE 107 BONITA SPRINGS, FL 34135 (239) 405-8165 (239) 405-8163 FAX	project#: 2012-93 sheet #: 6 of 6

#### **EXHIBIT "B"**

### RHODES & RHODES LAND SURVEYING, INC.

28100 BONITA GRANDE DRIVE, SUITE 107 BONITA SPRINGS, FL 34135 PHONE (239) 405-8166 FAX (239) 405-8163

#### LEGAL DESCRIPTION

A PARCEL OR TRACT OF LAND SITUATED IN THE STATE OF FLORIDA, COUNTY OF COLLIER, LYING IN SECTIONS 10, 11, 15 AND 22, TOWNSHIP 48 SOUTH, RANGE 26 EAST, SAID PARCEL ALSO BEING A PORTION OF ESPLANADE GOLF AND COUNTRY CLUB OF NAPLES, AS RECORDED IN PLAT BOOK 53, PAGES 1 THROUGH 64 (INCLUSIVE) AND A PORTION OF ESPLANADE GOLF AND COUNTRY CLUB OF NAPLES DILILLO PARCEL, AS RECORDED IN PLAT BOOK 61, PAGES 73 THROUGH 76 (INCLUSIVE) AND BEING FURTHER DESCRIBED AS FOLLOWS:

BEGINNING AT THE SOUTHEAST CORNER OF THE SOUTHWEST QUARTER OF SECTION 22, TOWNSHIP 48 SOUTH, RANGE 26 EAST, COLLIER COUNTY, FLORIDA, SAID POINT ALSO BEING ON THE SOUTHERLY BOUNDARY OF SAID ESPLANADE GOLF AND COUNTRY CLUB OF NAPLES AS RECORDED IN PLAT BOOK 53. PAGES 1 THROUGH 64 (INCLUSIVE); THENCE ALONG THE SOUTHERLY BOUNDARY OF THE PLAT OF SAID ESPLANADE GOLF AND COUNTRY CLUB OF NAPLES, NORTH 89°58'48" WEST, A DISTANCE OF 990.32 FEET; THENCE NORTH 00°17'41" WEST, A DISTANCE OF 1332.48 FEET; THENCE NORTH 89°59'45" EAST, A DISTANCE OF 328.98 FEET; THENCE NORTH 00°20'27" WEST, A DISTANCE OF 1332.63 FEET TO AN INTERSECTION WITH THE SOUTH LINE OF THE NORTHWEST QUARTER OF SECTION 22, TOWNSHIP 48 SOUTH, RANGE 26 EAST; THENCE ALONG SAID SOUTH FRACTION LINE, SOUTH 89°58'17" WEST, A DISTANCE OF 655.76 FEET; THENCE NORTH 00°14'37" WEST, A DISTANCE OF 1332.01 FEET; THENCE ALONG SAID FRACTION LINE, SOUTH 89°57'09" WEST, A DISTANCE 653.40 FEET; THENCE NORTH 00°09'00" WEST, A DISTANCE OF 1332.05 FEET TO AN INTERSECTION WITH THE NORTH LINE OF SAID SECTION 22; THENCE ALONG THE NORTH LINE OF SAID SECTION 22, SOUTH 89°54'39" WEST, A DISTANCE OF 651.08 FEET TO THE NORTHWEST CORNER OF SAID SECTION 22, SAID POINT ALSO BEING THE SOUTHWEST CORNER OF SECTION 15, TOWNSHIP 48 SOUTH, RANGE 26 EAST AND ALSO BEING THE WESTERLY BOUNDARY OF SAID PLAT OF ESPLANADE GOLF AND COUNTRY CLUB OF NAPLES; THENCE ALONG THE WEST LINE OF SAID SECTION 15 AND THE WESTERLY BOUNDARY OF SAID ESPLANADE PLAT THE FOLLOWING TWO COURSES, COURSE ONE: NORTH 00°07'09" WEST, A DISTANCE OF 2,663.01 FEET TO THE NORTHWEST CORNER OF THE SOUTHWEST QUARTER OF SAID SECTION 15; COURSE TWO: THENCE ALONG THE WEST LINE OF THE NORTHWEST QUARTER OF SAID SECTION 15, NORTH 00°07'13" WEST, A DISTANCE OF 988.29 FEET TO A POINT ON A NON-TANGENTIAL CURVE, SAID POINT ALSO BEING THE SOUTHWEST CORNER OF TRACT "P6" OF SAID PLAT OF ESPLANADE GOLF AND COUNTRY CLUB OF NAPLES; THENCE ALONG THE SOUTHERLY BOUNDARY OF SAID TRACT "P6" THE FOLLOWING 45 COURSES; COURSE ONE: NORTHEASTERLY, 185.62 FEET ALONG THE ARC OF A CIRCULAR CURVE, CONCAVE NORTHWESTERLY, HAVING A RADIUS OF 359.00 FEET, THROUGH A CENTRAL ANGLE OF 29°37'31" AND BEING SUBTENDED BY A CHORD THAT BEARS NORTH 54°28'20" EAST, 183.56 FEET TO A POINT OF REVERSE CURVATURE; COURSE TWO: THENCE NORTHEASTERLY, 124.90 FEET ALONG THE ARC OF A CIRCULAR CURVE, CONCAVE SOUTHEASTERLY, HAVING A RADIUS OF 381.00 FEET, THROUGH A CENTRAL ANGLE OF 18°46'59" AND BEING SUBTENDED BY A CHORD THAT BEARS NORTH 49°03'05" EAST, 124.34 FEET TO A POINT OF REVERSE CURVATURE; COURSE THREE: THENCE NORTHEASTERLY, 150.54 FEET ALONG THE ARC OF A CIRCULAR CURVE, CONCAVE NORTHWESTERLY, HAVING A RADIUS OF 312.00 FEET, THROUGH A CENTRAL ANGLE OF 27°38'40" AND BEING SUBTENDED BY A CHORD THAT BEARS NORTH 44°37'14" EAST, 149.08 FEET TO A POINT OF REVERSE CURVATURE; COURSE FOUR: THENCE NORTHEASTERLY, 123.39 FEET ALONG THE ARC OF A CIRCULAR CURVE, CONCAVE SOUTHEASTERLY, HAVING A RADIUS OF 1,988.00 FEET, THROUGH A CENTRAL ANGLE OF 03°33'22" AND BEING SUBTENDED BY A CHORD THAT BEARS NORTH 32°34'35" EAST, 123.37 FEET TO A POINT OF REVERSE CURVATURE; COURSE FIVE: THENCE NORTHERLY, 252.43 FEET ALONG THE ARC OF A CIRCULAR CURVE, CONCAVE WESTERLY, HAVING A RADIUS OF 412.00 FEET, THROUGH A CENTRAL ANGLE OF 35°06'17" AND BEING SUBTENDED BY A CHORD THAT BEARS NORTH 16°48'08" EAST, 248.50 FEET TO A POINT

28100 BONITA GRANDE DRIVE, SUITE 107 BONITA SPRINGS, FL 34135 PHONE (239) 405-8166 FAX (239) 405-8163

OF REVERSE CURVATURE; COURSE SIX: THENCE NORTHERLY, 81.37 FEET ALONG THE ARC OF A CIRCULAR CURVE, CONCAVE EASTERLY, HAVING A RADIUS OF 188.00 FEET, THROUGH A CENTRAL ANGLE OF 24°47'52" AND BEING SUBTENDED BY A CHORD THAT BEARS NORTH 11°38'55" EAST, 80.73 FEET; COURSE SEVEN: THENCE NORTH 24°02'48" EAST, A DISTANCE OF 139.54 FEET TO A POINT OF CURVATURE; COURSE EIGHT: THENCE EASTERLY, 184.18 FEET ALONG THE ARC OF A CIRCULAR CURVE, CONCAVE SOUTHERLY, HAVING A RADIUS OF 98.00 FEET, THROUGH A CENTRAL ANGLE OF 107°41'02" AND BEING SUBTENDED BY A CHORD THAT BEARS NORTH 77°53'19" EAST, 158.25 FEET TO A POINT OF REVERSE CURVATURE; COURSE NINE: THENCE EASTERLY, 199.50 FEET ALONG THE ARC OF A CIRCULAR CURVE, CONCAVE NORTHERLY, HAVING A RADIUS OF 212.00 FEET, THROUGH A CENTRAL ANGLE OF 53°55'06" AND BEING SUBTENDED BY A CHORD THAT BEARS SOUTH 75°13'43" EAST, 192.22 FEET; COURSE TEN: THENCE NORTH 77°48'44" EAST, A DISTANCE OF 98.12 FEET TO A POINT OF CURVATURE; COURSE ELEVEN: THENCE EASTERLY, 68.66 FEET ALONG THE ARC OF A CIRCULAR CURVE, CONCAVE SOUTHERLY, HAVING A RADIUS OF 88.00 FEET, THROUGH A CENTRAL ANGLE OF 44°42'20" AND BEING SUBTENDED BY A CHORD THAT BEARS SOUTH 79°50'06" EAST, 66.93 FEET; COURSE TWELVE: THENCE SOUTH 57°28'56" EAST, A DISTANCE OF 38.87 FEET TO A POINT OF CURVATURE; COURSE THIRTEEN: THENCE EASTERLY, 140.15 FEET ALONG THE ARC OF A CIRCULAR CURVE, CONCAVE NORTHERLY. HAVING A RADIUS OF 112.00 FEET, THROUGH A CENTRAL ANGLE OF 71°41'55" AND BEING SUBTENDED BY A CHORD THAT BEARS NORTH 86°40'07" EAST, 131.19 FEET TO A POINT OF REVERSE CURVATURE; COURSE FOURTEEN: THENCE NORTHEASTERLY, 113.60 FEET ALONG THE ARC OF A CIRCULAR CURVE, CONCAVE SOUTHEASTERLY, HAVING A RADIUS OF 225.00 FEET, THROUGH A CENTRAL ANGLE OF 28°55'44" AND BEING SUBTENDED BY A CHORD THAT BEARS NORTH 65°17'01" EAST, 112.40 FEET TO A POINT OF REVERSE CURVATURE; COURSE FIFTEEN: THENCE NORTHEASTERLY, 101.15 FEET ALONG THE ARC OF A CIRCULAR CURVE, CONCAVE NORTHWESTERLY, HAVING A RADIUS OF 212.00 FEET, THROUGH A CENTRAL ANGLE OF 27°20'10" AND BEING SUBTENDED BY A CHORD THAT BEARS NORTH 66°04'48" EAST, 100.19 FEET TO A POINT OF REVERSE CURVATURE; COURSE SIXTEEN: THENCE EASTERLY, 38.76 FEET ALONG THE ARC OF A CIRCULAR CURVE, CONCAVE SOUTHERLY, HAVING A RADIUS OF 38.00 FEET, THROUGH A CENTRAL ANGLE OF 58°26'43" AND BEING SUBTENDED BY A CHORD THAT BEARS NORTH 81°38'05" EAST, 37.10 FEET TO A POINT OF REVERSE CURVATURE; COURSE SEVENTEEN: THENCE EASTERLY, 119.37 FEET ALONG THE ARC OF A CIRCULAR CURVE, CONCAVE NORTHERLY, HAVING A RADIUS OF 212.00 FEET, THROUGH A CENTRAL ANGLE OF 32°15'37" AND BEING SUBTENDED BY A CHORD THAT BEARS SOUTH 85°16'22" EAST, 117.80 FEET TO A POINT OF REVERSE CURVATURE; COURSE EIGHTEEN: THENCE EASTERLY, 75.62 FEET ALONG THE ARC OF A CIRCULAR CURVE, CONCAVE SOUTHERLY, HAVING A RADIUS OF 188.00 FEET, THROUGH A CENTRAL ANGLE OF 23°02'51" AND BEING SUBTENDED BY A CHORD THAT BEARS SOUTH 89°52'45" EAST, 75.12 FEET TO A POINT OF REVERSE CURVATURE; COURSE NINETEEN: THENCE EASTERLY, 172.97 FEET ALONG THE ARC OF A CIRCULAR CURVE, CONCAVE NORTHERLY, HAVING A RADIUS OF 212.00 FEET, THROUGH A CENTRAL ANGLE OF 46°44'53" AND BEING SUBTENDED BY A CHORD THAT BEARS NORTH 78°16'14" EAST, 168.21 FEET TO A POINT OF REVERSE CURVATURE; COURSE TWENTY: THENCE EASTERLY, 92.94 FEET ALONG THE ARC OF A CIRCULAR CURVE, CONCAVE SOUTHERLY, HAVING A RADIUS OF 188.00 FEET, THROUGH A CENTRAL ANGLE OF 28°19'29" AND BEING SUBTENDED BY A CHORD THAT BEARS NORTH 69°03'32" EAST, 92.00 FEET TO A POINT OF REVERSE CURVATURE; COURSE TWENTY-ONE: THENCE EASTERLY, 113.65 FEET ALONG THE ARC OF A CIRCULAR CURVE, CONCAVE NORTHWESTERLY, HAVING A RADIUS OF 212.00 FEET, THROUGH A CENTRAL ANGLE OF 30°42'52" AND BEING SUBTENDED BY A CHORD THAT BEARS NORTH 67°51'50" EAST, 112.29 FEET; COURSE TWENTY-TWO: THENCE NORTH 52°30'22" EAST, A DISTANCE OF 75.67 FEET TO A POINT OF CURVATURE; COURSE TWENTY-THREE: THENCE EASTERLY, 185.77 FEET ALONG THE ARC OF A CIRCULAR CURVE, CONCAVE SOUTHERLY, HAVING A RADIUS OF 188.00 FEET, THROUGH A CENTRAL ANGLE OF 56°37'01" AND BEING SUBTENDED BY A CHORD THAT BEARS NORTH 80°48'53" EAST, 178.31 FEET; COURSE TWENTY-FOUR: THENCE SOUTH 70°52'38" EAST, A DISTANCE OF 215.48 FEET TO A POINT OF CURVATURE; COURSE TWENTY-FIVE: THENCE EASTERLY, 84.99 FEET ALONG THE ARC OF A CIRCULAR CURVE, CONCAVE NORTHERLY,

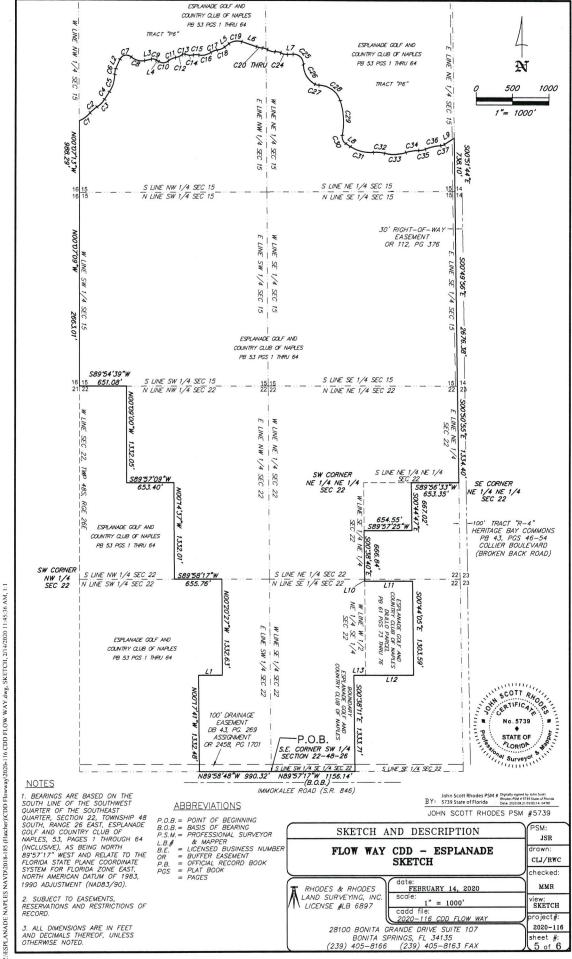
28100 BONITA GRANDE DRIVE, SUITE 107 BONITA SPRINGS, FL 34135 PHONE (239) 405-8166 FAX (239) 405-8163

HAVING A RADIUS OF 312.00 FEET, THROUGH A CENTRAL ANGLE OF 15°36'30" AND BEING SUBTENDED BY A CHORD THAT BEARS SOUTH 78°40'53" EAST, 84.73 FEET TO A POINT OF REVERSE CURVATURE: COURSE TWENTY-SIX: THENCE EASTERLY, 72.99 FEET ALONG THE ARC OF A CIRCULAR CURVE, CONCAVE SOUTHERLY, HAVING A RADIUS OF 138.00 FEET, THROUGH A CENTRAL ANGLE OF 30°18'09" AND BEING SUBTENDED BY A CHORD THAT BEARS SOUTH 71°20'03" EAST, 72.14 FEET TO A POINT OF REVERSE CURVATURE; COURSE TWENTY-SEVEN: THENCE EASTERLY, 109.44 FEET ALONG THE ARC OF A CIRCULAR CURVE, CONCAVE NORTHERLY, HAVING A RADIUS OF 162.00 FEET, THROUGH A CENTRAL ANGLE OF 38°42'28" AND BEING SUBTENDED BY A CHORD THAT BEARS SOUTH 75°32'13" EAST, 107.37 FEET TO A POINT OF REVERSE CURVATURE; COURSE TWENTY-EIGHT: THENCE EASTERLY, 82.55 FEET ALONG THE ARC OF A CIRCULAR CURVE, CONCAVE SOUTHERLY, HAVING A RADIUS OF 138.00 FEET, THROUGH A CENTRAL ANGLE OF 34°16'32" AND BEING SUBTENDED BY A CHORD THAT BEARS SOUTH 77°45'11" EAST, 81.33 FEET TO A POINT OF REVERSE CURVATURE; COURSE TWENTY-NINE: THENCE EASTERLY, 91.37 FEET ALONG THE ARC OF A CIRCULAR CURVE, CONCAVE NORTHERLY, HAVING A RADIUS OF 162.00 FEET, THROUGH A CENTRAL ANGLE OF 32°18'53" AND BEING SUBTENDED BY A CHORD THAT BEARS SOUTH 76°46'21" EAST, 90.16 FEET; COURSE THIRTY: THENCE NORTH 87°04'12" EAST, A DISTANCE OF 80.88 FEET TO A POINT OF CURVATURE; COURSE THIRTY-ONE: THENCE SOUTHEASTERLY, 224.07 FEET ALONG THE ARC OF A CIRCULAR CURVE, CONCAVE SOUTHWESTERLY, HAVING A RADIUS OF 138.00 FEET, THROUGH A CENTRAL ANGLE OF 93°01'46" AND BEING SUBTENDED BY A CHORD THAT BEARS SOUTH 46°24'55" EAST, 200.25 FEET TO A POINT OF REVERSE CURVATURE; COURSE THIRTY-TWO: THENCE SOUTHEASTERLY, 330.36 FEET ALONG THE ARC OF A CIRCULAR CURVE, CONCAVE NORTHEASTERLY, HAVING A RADIUS OF 312.00 FEET, THROUGH A CENTRAL ANGLE OF 60°40'03" AND BEING SUBTENDED BY A CHORD THAT BEARS SOUTH 30°14'03" EAST, 315.14 FEET TO A POINT OF COMPOUND CURVATURE; COURSE THIRTY-THREE: THENCE EASTERLY, 57.69 FEET ALONG THE ARC OF A CIRCULAR CURVE, CONCAVE NORTHERLY, HAVING A RADIUS OF 112.00 FEET, THROUGH A CENTRAL ANGLE OF 29°30'43" AND BEING SUBTENDED BY A CHORD THAT BEARS SOUTH 75°19'26" EAST, 57.05 FEET TO A POINT OF REVERSE CURVATURE; COURSE THIRTY-FOUR: THENCE SOUTHEASTERLY, 383.12 FEET ALONG THE ARC OF A CIRCULAR CURVE, CONCAVE SOUTHWESTERLY, HAVING A RADIUS OF 308.00 FEET, THROUGH A CENTRAL ANGLE OF 71°16'11" AND BEING SUBTENDED BY A CHORD THAT BEARS SOUTH 54°26'42" EAST, 358.89 FEET TO A POINT OF COMPOUND CURVATURE; COURSE THIRTY-FIVE: THENCE SOUTHERLY, 484.39 FEET ALONG THE ARC OF A CIRCULAR CURVE, CONCAVE WESTERLY, HAVING A RADIUS OF 908.00 FEET, THROUGH A CENTRAL ANGLE OF 30°33'57" AND BEING SUBTENDED BY A CHORD THAT BEARS SOUTH 03°31'38" EAST, 478.67 FEET TO A POINT OF REVERSE CURVATURE; COURSE THIRTY-SIX: THENCE SOUTHEASTERLY, 134.34 FEET ALONG THE ARC OF A CIRCULAR CURVE, CONCAVE NORTHEASTERLY, HAVING A RADIUS OF 112.00 FEET, THROUGH A CENTRAL ANGLE OF 68°43'29" AND BEING SUBTENDED BY A CHORD THAT BEARS SOUTH 22°36'24" EAST, 126.43 FEET; COURSE THIRTY-SEVEN: THENCE SOUTH 56°58'09" EAST, A DISTANCE OF 74.98 FEET TO A POINT OF CURVATURE; COURSE THIRTY-EIGHT: THENCE EASTERLY, 333.98 FEET ALONG THE ARC OF A CIRCULAR CURVE, CONCAVE NORTHERLY, HAVING A RADIUS OF 512.00 FEET, THROUGH A CENTRAL ANGLE OF 37°22'29" AND BEING SUBTENDED BY A CHORD THAT BEARS SOUTH 75°39'23" EAST, 328.09 FEET TO A POINT OF REVERSE CURVATURE; COURSE THIRTY-NINE: THENCE EASTERLY, 155.66 FEET ALONG THE ARC OF A CIRCULAR CURVE, CONCAVE SOUTHERLY, HAVING A RADIUS OF 488.00 FEET, THROUGH A CENTRAL ANGLE OF 18°16'33" AND BEING SUBTENDED BY A CHORD THAT BEARS SOUTH 85°12'21" EAST, 155.00 FEET TO A POINT OF REVERSE CURVATURE; COURSE FORTY: THENCE EASTERLY, 297.82 FEET ALONG THE ARC OF A CIRCULAR CURVE, CONCAVE NORTHERLY, HAVING A RADIUS OF 512.00 FEET, THROUGH A CENTRAL ANGLE OF 33°19'39" AND BEING SUBTENDED BY A CHORD THAT BEARS NORTH 87°16'06" EAST, 293.64 FEET TO A POINT OF REVERSE CURVATURE; COURSE FORTY-ONE: THENCE EASTERLY, 178.15 FEET ALONG THE ARC OF A CIRCULAR CURVE, CONCAVE SOUTHERLY, HAVING A RADIUS OF 488.00 FEET, THROUGH A CENTRAL ANGLE OF 20°54'59" AND BEING SUBTENDED BY A CHORD THAT BEARS NORTH 81°03'46" EAST, 177.16 FEET TO A POINT OF REVERSE CURVATURE; COURSE FORTY-TWO: THENCE EASTERLY, 94.41 FEET ALONG THE ARC OF A

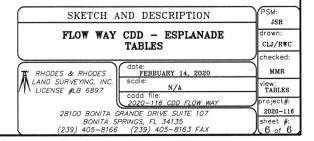
28100 BONITA GRANDE DRIVE, SUITE 107 BONITA SPRINGS, FL 34135 PHONE (239) 405-8166 FAX (239) 405-8163

CIRCULAR CURVE, CONCAVE NORTHERLY, HAVING A RADIUS OF 212.00 FEET, THROUGH A CENTRAL ANGLE OF 25°30'56" AND BEING SUBTENDED BY A CHORD THAT BEARS NORTH 78°45'47" EAST, 93.63 FEET TO A POINT OF REVERSE CURVATURE; COURSE FORTY-THREE: THENCE EASTERLY, 217.08 FEET ALONG THE ARC OF A CIRCULAR CURVE, CONCAVE SOUTHERLY, HAVING A RADIUS OF 588.00 FEET, THROUGH A CENTRAL ANGLE OF 21°09'09" AND BEING SUBTENDED BY A CHORD THAT BEARS NORTH 76°34'54" EAST, 215.85 FEET TO A POINT OF REVERSE CURVATURE; COURSE FORTY-FOUR: THENCE EASTERLY, 54.98 FEET ALONG THE ARC OF A CIRCULAR CURVE, CONCAVE NORTHERLY, HAVING A RADIUS OF 103.00 FEET, THROUGH A CENTRAL ANGLE OF 30°35'07" AND BEING SUBTENDED BY A CHORD THAT BEARS NORTH 71°51'55" EAST, 54.33 FEET; COURSE FORTY-FIVE: THENCE NORTH 56°34'20" EAST, A DISTANCE OF 160.60 FEET TO THE SOUTHEAST CORNER OF SAID TRACT "P6" AND AN INTERSECTION WITH THE EASTERLY BOUNDARY OF SAID PLAT OF ESPLANADE GOLF AND COUNTRY CLUB OF NAPLES; THENCE ALONG SAID EASTERLY BOUNDARY OF ESPLANADE GOLF AND COUNTRY CLUB OF NAPLES THE FOLLOWING FOUR COURSES; COURSE ONE: THENCE SOUTH 00°51'44" EAST, A DISTANCE OF 738.10 FEET; COURSE TWO: THENCE SOUTH 00°49'56" EAST, A DISTANCE OF 2,676.38 FEET TO THE SOUTHEAST CORNER OF SAID SECTION 15 AND THE NORTHEAST CORNER OF SECTION 22; COURSE THREE: SOUTH 00°50'55" EAST, A DISTANCE OF 1,334.40 FEET; COURSE FOUR: THENCE SOUTH 89°56'33" WEST, A DISTANCE OF 635.35 FEET; THENCE SOUTH 00°44'47" EAST, A DISTANCE OF 654.55 FEET TO AN INTERSECTION WITH SAID EASTERLY BOUNDARY OF SAID PLAT OF ESPLANADE GOLF AND COUNTRY CLUB OF NAPLES; THENCE ALONG SAID EASTERLY BOUNDARY OF SAID PLAT OF ESPLANADE GOLF AND COUNTRY CLUB OF NAPLES THE FOLLOWING TWO COURSES; COURSE ONE: THENCE SOUTH 00°38'40" EAST, A DISTANCE OF 666.84 FEET TO THE SOUTHEAST CORNER OF THE NORTHEAST QUARTER OF THE NORTHEAST QUARTER OF SAID SECTION 22; COURSE TWO: THENCE SOUTH 00°38'11" EAST, A DISTANCE OF 30.52 FEET TO AN INTERSECTION WITH THE BOUNDARY OF ESPLANADE GOLF AND COUNTRY CLUB OF NAPLES DILILLO PARCEL, ACCORDING TO THE PLAT THEREOF RECORDED IN PLAT BOOK 61, PAGES 73 THROUGH 76 (INCLUSIVE) OF THE PUBLIC RECORDS OF SAID COLLIER COUNTY, FLORIDA; THENCE ALONG SAID BOUNDARY OF SAID PLAT OF ESPLANADE GOLF AND COUNTRY CLUB OF NAPLES DILILLO PARCEL THE FOLLOWING THREE COURSES: COURSE ONE: THENCE NORTH 89°59'08" EAST, A DISTANCE OF 655.79 FEET; COURSE TWO: THENCE SOUTH 00°44'05" EAST, A DISTANCE OF 1,303.59 FEET; COURSE THREE: THENCE NORTH 89°59'29" WEST, A DISTANCE OF 658.03 FEET TO AN INTERSECTION WITH SAID EASTERLY BOUNDARY OF THE PLAT OF ESPLANADE GOLF AND COUNTRY CLUB OF NAPLES; THENCE CONTINUE ALONG THE BOUNDARY OF SAID PLAT THE FOLLOWING THREE COURSES: COURSE ONE: THENCE NORTH 89°59'29" WEST, A DISTANCE OF 164.50 FEET; COURSE TWO: THENCE SOUTH 00°38'11" EAST, A DISTANCE OF 1,333.71 FEET TO AN INTERSECTION WITH THE SOUTH LINE OF THE SOUTHWEST QUARTER OF THE SOUTHEAST QUARTER OF SAID SECTION 22; COURSE THREE: THENCE ALONG SAID SOUTH LINE, NORTH 89°57'17" WEST, A DISTANCE OF 1,156.14 FEET TO THE POINT OF BEGINNING.

PARCEL CONTAINS 859.40 ACRES, OR 37,435,462 SQUARE FEET, MORE OR LESS.



CURVE	RADIUS	DELTA	ARC	CHORD	CHORD BEARING
C1	359.00'	29.37'31"	185.62'	183.56	N54°28'20"E
C2	381.00'	18 <b>°</b> 46′59″	124.90'	124.34	N49°03'05"E
C3	312.00'	27'38'40"	150.54	149.08'	N44°37'14"E
C4	1988.00'	3'33'22"	123.39'	123.37'	N32°34'35"E
C5	412.00'	35°06'17"	252.43'	248.50'	N16°48'08"E
C6	188.00'	24'47'52"	81.37'	80.73'	N11°38'55"E
C7	98.00'	107°41′02″	184.18'	158.25	N77*53'19"E
C8	212.00'	<i>53*55'06"</i>	199.50'	192.22'	S7513'43"E
<i>C9</i>	88.00°	44*42'20"	68.66'	66.93'	S79*50'06"E
C10	112.00'	71°41'55"	140.15	131.19'	N86°40'07"E
C11	225.00'	28.55'44"	113.60'	112.40'	N65°17'01"E
C12	212.00'	27'20'10"	101.15'	100.19'	N66°04'48"E
C13	<i>38.00</i> ′	<i>58°26'43</i> "	38.76	37.10'	N81°38'05"E
C14	212.00'	3215'37"	119.37'	117.80'	S85°16'22"E
C15	188.00'	23°02′51"	75.62'	75.12'	S89*52'45"E
C16	212.00'	46 44 '53"	172.97'	168.21'	N781614"E
C17	188.00'	2819'29"	92.94'	92.00'	N69°03'32"E
C18	212.00'	30°42'52"	113.65	112.29'	N67°51'50"E
C19	188.00'	56 37'01"	185.77'	178.31	N80°48'53"E
C20	312.00'	15'36'30"	84.99'	84.73'	S78°40'53"E
C21	138.00'	3018'09"	72.99'	72.14'	S71°20'03"E
C22	162.00'	38°42'28"	109.44	107.37	S75*32'13"E
C23	138.00'	34'16'32"	82.55	81.33'	S77°45'11"E
C24	162.00'	3218'53"	91.37'	90.16'	S76°46'21"E
C25	138.00'	93°01'46"	224.07'	200.25	S46 24 55 E
C26	312.00'	60°40'03"	330.36	315.14'	S30°14'03"E
C27	112.00'	29°30′43″	57.69'	57.05	S7519'26"E
C28	308.00'	71"16'11"	383.12'	358.89	S54°26'42"E
C29	908.00'	<i>30°33'57"</i>	484.39	478.67	S03*31'38"E
C30	112.00'	68'43'29"	134.34'	126.43'	S22°36'24"E
C31	512.00'	37'22'29"	333.98'	328.09	S75*39'23"E
C32	488.00'	1816'33"	155.66	155.00	S85°12'21"E
C33	512.00'	3319'39"	297.82'	293.64	N8716'06"E
C34	488.00'	20.54'59"	178.15	177.16'	N81°03'46"E
C35	212.00'	25 30 56"	94.41'	93.63'	N78°45'47"E
C36	588.00°	21'09'09"	217.08	215.85	N76°34'54"E
C37	103.00'	30'35'07"	54.98'	54.33'	N71°51'55"E





## RON DESANTIS Governor

LAUREL M. LEE Secretary of State

October 16, 2020

Ms. Martha S. Vergara, BMR & VAB Senior Deputy Clerk Office of the Clerk of the Circuit Court & Comptroller of Collier County 3329 Tamiami Trail E, Suite #401 Naples, Florida 34112

Dear Ms. Cannon:

Pursuant to the provisions of Section 125.66, Florida Statutes, this will acknowledge receipt of your electronic copy of Collier County Ordinance No. 2020-30, which was filed in this office on October 15, 2020.

Sincerely,

Ernest L. Reddick Program Administrator

ELR/lb